

The copyright of this drawing is vested with C+W O'Brien Ltd and must not be copied or reproduced without the consent of the company.

Figured dimensions only to be taken from this drawing. DO NOT SCALE. All contractors must visit the site and be responsible for checking all


setting
out dimensions and notifying the architect of any discrepancies prior to

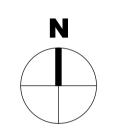
any manufacture or construction work.

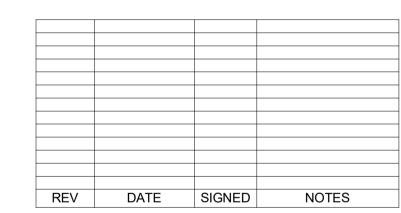
NOTES:

STATUTORY PLANNING NOTICE

This OS Map has been purchased as part of a planning pack from Ordnance Survey Ireland fro the purposes of making this planning application. The Map is reproduced under Licence from OSI Ordnance Survey Ireland Licence No. SU0000416







Project Stage

SHD Application

Clien

Joseph Costello, Absolute Limousines Ltd and Boherkill Property Development Ltd.

Project
Lands west of Old Belgard Road and north, south
and west of Cookstown Road, Cookstown
Industrial Estate, Tallaght, Dublin 24

Drawing Title
SITE LOCATION MAP

Drawn AB	SOD	Scale @ A	¹ As icated	12/02/19
Project No.		Drawing No.		
Drawing RIM	Nome			

Drawing BIM Name: P19127-CWO-00-00-DR-A-0001

- 10127 GWG 60 60 BR/X 60

CDE Area

Suitability Code Revision

C+W O'BRIEN



1 Sarsfield Quay, Arbour Hill, Dublin 7 t: 01 518 0170 e: admin@cwoarchitects.ie Dublin I London I Warwick I Manchester www.cwoarchitects.ie

